



JASPER NATIONAL PARK Winter Guide



O Marmot Meadow



WELCOME



The winter season in Jasper National Park is such a beautiful time to visit. From our snow covered mountain peaks to our lightly dusted forests, the landscape is a winter wonderland awaiting adventure.

Whether you enjoy snowshoeing, skiing, skating, biking or winter walking, the options for winter activities are endless. Take your winter activity experience to the next level, and get out at night to enjoy the second largest dark sky preserve on the planet. Most nights you can look up and see billions of stars dancing overhead (and if you are lucky, the northern lights)!

The year 2017 marks Canada's 150th birthday which means we will be celebrating all year long! With free park entry for the entire year, we welcome you and your family to visit us as often as you can.

What's Inside?

Jasper Townsite
Winter Adventures
Winter Sightseeing Map
Trail Map
Snowshoeing
Walking, Biking and Skating
Cross-country Skiing
Downhill and Light Touring Skiing
Interpretation and Events
Maligne Valley and Caribou
Winter Camping
lcefields Parkway Map
Winter Wildlife
Winter Driving Safety

3

9

10

11

12

14

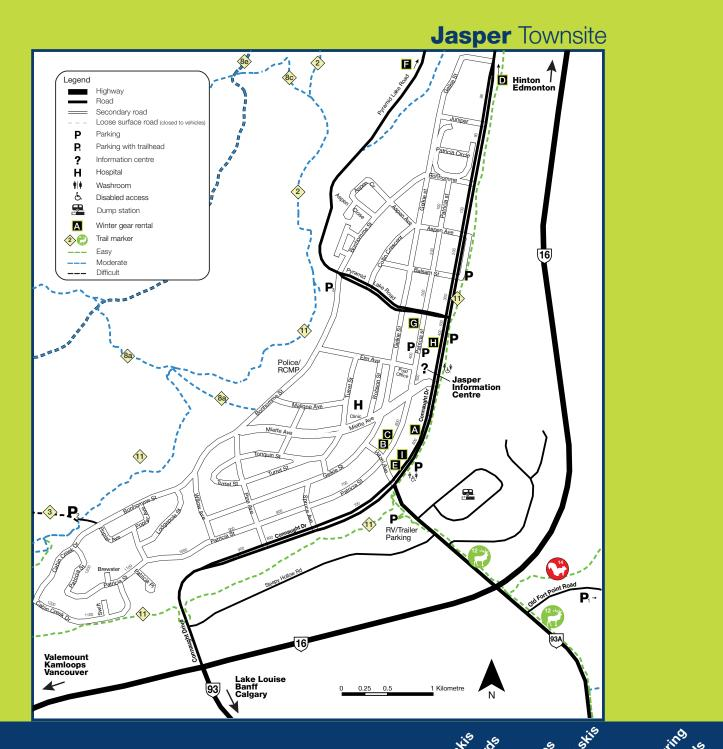
15

16

18 20

22

23



Winter Gear Rentals	Don	ntill Stor	NO ON	leats snow	heroet +.cc	untry .	illes to	e ^s Alqi	e ^{tour} Solito
EDGE CONTROL 626 Connaught Dr. 780-852-4945	\checkmark	\checkmark	\checkmark	\checkmark	\checkmark			✓	
B FREEWHEEL CYCLE 618 Patricia St. 780-852-3898	\checkmark	\checkmark				\checkmark			\checkmark
GRAVITY GEAR 618 Patricia St. 780-852-3155				\checkmark				✓	
JASPER PARK LODGE 1 Old Lodge Rd. 780-852-3301			✓	✓	✓	✓	✓		
PURE OUTDOOR 632 Connaught Dr. 780-852-4717	\checkmark	\checkmark	\checkmark	\checkmark	✓			✓	
PYRAMID LAKE RESORT Pyramid Lake Rd. 1-888-852-7737				✓		✓	✓		
G SOURCE FOR SPORTS 406 Patricia St. 780-852-3654	\checkmark	\checkmark	\checkmark	\checkmark	✓	\checkmark	✓	✓	
TOTEM SKI SHOP 408 Connaught Dr. 780-852-3078	✓	\checkmark	\checkmark	\checkmark	\checkmark			ĺ	
VICIOUS CYCLE 630 Connaught Dr. 780-852-1111		\checkmark				\checkmark			\checkmark

Directory

PARKS CANADA JASPER INFORMATION CENTRE 500 Connaught Drive 780-852-6176 • *pc.gc.ca/jasper* pc.gc.ca/jasperwinter

WINTER HOURS: NOV. 1 - MAY 18 Daily 9:00 a.m. - 5:00 p.m. **CLOSED** Christmas Day, Boxing Day and New Year's Day

SOCIAL MEDIA JasperNP JASPER TRAIL CONDITIONS REPORT pc.gc.ca/jaspertrails **TOURISM JASPER**

- 780-852-6236 *jasper.travel* FRIENDS OF JASPER NATIONAL PARK
- Maps and guide books: 780-852-4341 • friendsofjasper.com
- 1-877-737-3783

Online booking: reservation.pc.gc.ca

Jasper weather: 780-852-3185 weather.gc.ca Road conditions: 511 alberta511.ca

EMERGENCY

Dial 911

Cell phones are not always reliable. 780-852-3100 (satellite)

Winter Adventures at your fingertips

Ski to Leach Lake

Take your cross-country skis up to the Leach Lake Trail ((s), page 12). Enjoy the stunning views of Mount Kerkeslin as you ski along gentle rolling terrain.

Walk to Lower Sunwapta Falls

Enjoy a nice quiet walk or snowshoe to lower Sunwapta Falls ((κ) , page 10). Observe the spectacular ice formations as you walk downstream, a short 2.6-km return trip.

Snowshoe by a Glacier

Strap on the snowshoes, layer up and get up close and personal with the magnificent Athabasca Glacier on the Toe of the Glacier Route ((L), page 10). Be sure to check road conditions prior to heading out (see page 23). Caution: This route is not marked.

Explore the Pyramid Bench area

Begin your journey by venturing up the Pyramid Lake Road which is accessible from the townsite. There are several trailheads along the way to Pyramid Lake that offer access to an extensive trail system perfect for snowshoeing, winter walking and fat biking. Follow the snowshoe trail markers and take off from Pyramid Lake to try the Pyramid Overlook Trail ((B), page 10) or check out the Edge of the Bench Trail ((A), page 10) and take in the stunning views.

Hike along a River

Head out on the Red Squirrel Trail to Big Horn Alley (AD), page 11) by foot, and use the Easy Trail System to get across the river at Old Fort Point. Enjoy views of the Athabasca River, don't forget the camera!

Go for a Skate!

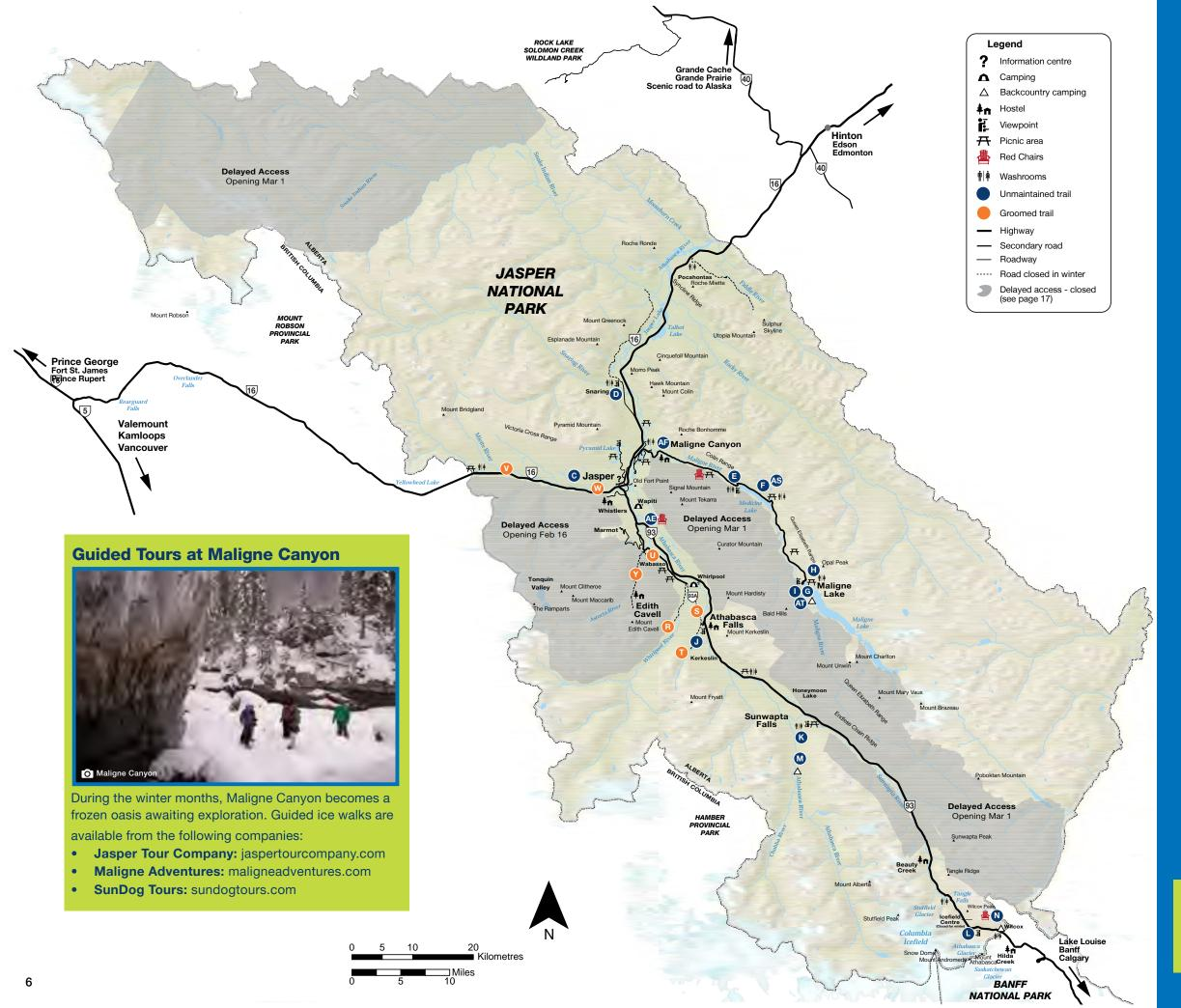
Pick up the skates and head to one of our picturesque frozen lakes. There are two great skating rinks that are cleared for you to enjoy. Experience iconic Pyramid Lake ((AQ), page 11) or head out to Jasper Park Lodge for a skate and hot chocolate on Mildred Lake (AP), page11).

Discover Marmot Meadows Winter Hub

A great place to spend the entire day, Marmot Meadows features a challenging 4-km groomed cross-country ski trail through the forest $((\mathbf{P}), (\mathbf{Q}), \text{ page 12})$, an easy loop through the meadows, and a winter shelter. On weekends, park interpreters offer programs and activities around the campfire, at the traditional tipi and on snowshoes

Park Guidelines

- Please respect dog restrictions and closures.
- Do not walk or snowshoe on groomed ski tracks.
- Leave no trace: pack out all of your garbage.



Sightseeing Opportunities

Pyramid Lake - 7 km

A short drive leaving from the back of town. Stop at Patricia Lake to take in some interpretation and stellar views. Continue a little further up Pyramid Road, and enjoy a stroll to Pyramid Island where you can get up close and personal with the exquisite Pyramid Mountain. Keep your eyes open for wildlife along the way!



Maligne Lake - 48 km

Around every corner of this 48-km road you'll find picturesque scenery. Stop at Medicine Lake (30 km) to take in the stunning mountain vistas. Then continue to the end of the road to discover the breathtaking Maligne Lake. Keep your eyes peeled for wildlife!

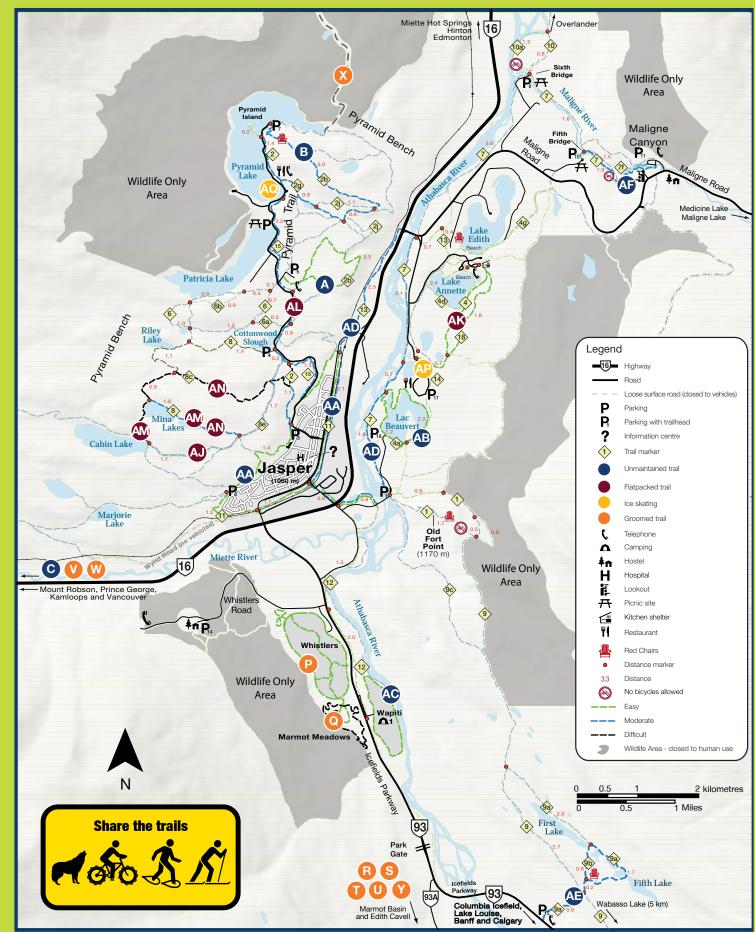
Icefields Parkway Highlights - 30 km, 54 km and 103 km

Travel down the Icefields Parkway (Highway 93), one of the most scenic drives on the planet! Take in the surreal ice formations at Athabasca Falls (30 km) and Sunwapta Falls (54 km), transformed by winter into frozen ice sculptures. Continue on to Athabasca Glacier area (103 km), where you can strap on your snowshoes and break trail below some of the highest peaks in the Canadian Rockies. Please watch for wildlife and respect the reduced speed zones along the way.



Warning! Roads can be very slippery or closed during bad weather. Check the road report at **alberta511.ca** or **drivebc.ca** before heading out. Please note there is no cell phone reception along the Maligne and Snaring roads or the Icefields Parkway.

Winter Activities



52

......

Trail Map

Snowshoeing

A great way to get the whole family out! Inspiring the exploration of untracked territory, snowshoeing is one of winter's most accessible activities. With such a variety of winter areas, Jasper is the perfect place to explore and create your own personal adventures.

Easy Moderate Difficult			
Trail and Activities 🔬 🐆 🎢	Distance	Description	Maps
PYRAMID BENCH			
A Edge of the Bench	4.2 km return	Enjoy spectacular townsite views.	р. 9
B Pyramid Overlook	5.5 km return	A loop trail with tremendous views.	р. 9
O Virl, Dorothy, Christine Lakes	8.6 km return	A beautiful forested trail with great lake views.	р. 6, 9
MOBERLY HOMESTEAD			
D Moberly Meadows	Variable	Blaze your own trail in a wide open meadow and explore historic buildings.	р. 6
MALIGNE VALLEY			
Medicine Lake	3 km return	Follow the lakeshore for beautiful open views.	Р. 6
F Beaver Lake	4 km return	A charming forested trail with lake views.	р. 6
G Moose Lake Loop	2.6 km loop	This trail will take you through scenic forest, over an old landslide and to Moose Lake.	Р. 6, 16
H Mary Schäffer Loop	3.2 km loop	A beautiful loop to a scenic viewpoint looking down Maligne Lake.	Р. 6, 16
Upper Moose Loop	6 km loop	Travel through forest then down to the lake.	р. 6,16
ICEFIELDS PARKWAY			
J Athabasca Falls River Trail	5 km return	Travel along the upper section of the Athabasca River offering great views of Mount Kerkeslin.	Р. 6, 13
K Lower Sunwapta Falls	2.6 km return	Walk along the river to a set of stunning falls.	р. 6-7
L Toe of the Glacier Route	5.4 km return	Magnificent views of the massive Athabasca Glacier.	р. 6-7
Big Bend	12.6 km return	A forested trail with phenomenal views of Dragon Peak and surrounding mountains.	р. 6-7
N Wilcox Viewpoint	4 km return	A short climb to an incredible view of the Athabasca and Dome glaciers.	р. 6-7

Lake Annette

Difficult

Easy

Moderate

Trail and Activities	Distance
WINTER WALKING 🛛 🕅 🗎	
A Jasper Discovery Trail	8.3 km loop
AB Lac Beauvert Loop	3.4 km loop
Wapiti Campground	Variable options
Red Squirrel to Big Horn Alley	10.6 km loop
A Valley of the Five Lakes	4.1 km loop
AF Maligne Canyon	Varied route optior
FAT BIKING 🛛 🚳 🎢	
(A) Cabin Lake Fire Road	6.8 km return
🐼 Woodpecker / Trail 4	3.6 km loop
A Pyramid Trail-Cottonwood Slough (P4) to Pyramid Lake Resort (P5)	8 km return
Mina-Cabin Loop	9.3 km return
AN Trail 8 to 8c	8.2 km loop
ICE SKATING 🔀 🏋	
AP Mildred Lake	Approx. 1 km loo
極 Pyramid Lake	Approx. 0.7 km looj

Walking, Biking and Skating

Hit the trails for a snowy hike! Make your way to one or all six of our red chair locations throughout the park (visit pc.gc.ca/jasperredchair). Hop on a fat bike for a more cruisy ride around our easily accessible trail network and skate to your heart's content on our picturesque frozen lakes.

	Description	Maps
	An interpretive loop trail with beautiful town views.	Р.9
	A loop trail around a lake with spectacular views.	р.9
	A forested trail with views of the Athabsaca River.	Р.9
	A loop with varied terrain along the Athabasca River.	р. 9
	A loop trail with a series of beautiful frozen lakes.	р. 9
s	Walk along the top of the canyon.	р. 6, 9
	A fairly moderate ride out to Cabin Lake and back with panoramic views.	р. 9
	Flat-packed by Fairmont, this loop travels through gently rolling terrain from Jasper Park Lodge to Lake Annette and back.	р. 9
	This cruisy trail climbs steadily to beautiful Pyramid Lake.	р. 9
	Sections of demanding terrain and scenic views on the west end of Pyramid Bench.	р. 9
	Great terrain for experienced riders.	р.9
b	Head out to Jasper Park Lodge and skate on stunning Mildred Lake.	Р.9

	stunning Mildred Lake.	
)	Skate on iconic Pyramid Lake.	р. 9

Cross-Country Skiing



Jasper offers up a great mix of cross-country ski trails with something for everyone. Relax with the whole family and take in the vistas on a casual ski around one of our easy campground trails or get your heart pumping up one of our steeplyascending fire roads.

Moderate Difficult Easy

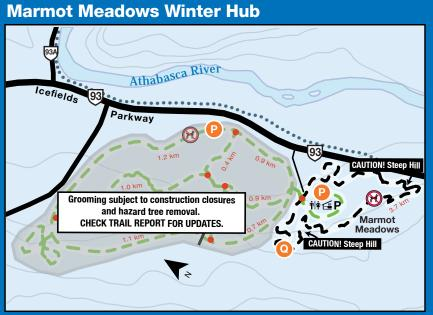
Trail and Activities	Distance	Description	Maps
MARMOT MEADOWS WINTER HUB			
Whistlers Loop	Variable options	Forested loop through the campground. Tracksetting varies due to construction.	р. 6,9,1 3
Re Run	4 km loop	Forested loop with challenging hills.	р. 6, 1 3
WHIRLPOOL WINTER HUB			
Whirlpool Trail	14 km return	Gentle terrain with river views.	р. 6, 13
Leach Lake Trail	8.4 km return	Beautiful mountain and lake views.	р. 6, 13
ATHABASCA FALLS AREA			
Geraldine Road	11.8 km return	Winding, challenging road with some views. Elevation gain: 532 m. Dogs allowed on Fryatt access	Р. 6, 13
OTHER AREAS			
Wabasso Campground	3.6 km loop	Gentle terrain along the river. Variable loops.	Р. 6
Decoigne	Variable options	Open meadows with rolling terrain.	Р. 6
Pipeline	11 km return	Gentle terrain with subtle ups and downs.	Р. 6
Pyramid Fire Road	15 km return	A steep climb with nice views. Elevation gain: 770 m	р.9
Cavell Road	23.2 km return	A steep climb with stunning views. Opens Feb. 16	Р. 6



Trail Etiquette

- Skiers going downhill have the right-of-way.
- Keep to the right when meeting oncoming skiers.
- When resting or visiting, move off the trail.
- When passing say "track please" and pass on left side.

12



Whirlpool and Athabasca Falls Winter Hub



Downhill and Light Touring Skiing

> Jasper offers up spectacular opportunities for all ski enthusiasts. Whether you're into carving up smooth corduroy runs at the ski hill or enjoying the quiet solitude of light backcountry touring, the park is your oyster for exploration!

Downhill

MARMOT BASIN

With short line-ups, wide open groomed runs, high alpine bowls and dry powdery snow, Marmot Basin offers world class skiing and snowboarding in the heart of the park. Sitting at an elevation of 1,698 m with a vertical drop of 914 m, Marmot has a varied range of terrain for all abilities. Ski lessons offered. Visit: *skimarmot.com*

Light Touring

Get off the beaten path and go ski touring in the park. Gliding across the snow on skis is one of the best ways to explore Jasper's untracked trails. From short to full day trips, take in breathtaking views as you wind your way along valley bottoms and over gentle rolling terrain. For the keen adventurer, try spending a wintery night at one of our unique winter camping destinations.

Easy Moderate Difficult			
Trail and Activities	Distance	Description	Maps
LIGHT TOURING			
AS Summit Lakes	9.6 km return	Old road with gentle rolling terrain. Enjoy breathtaking lake views.	р. 6-7
M Big Bend	14 km return	Forested trail that leads to stunning views. Option to winter camp.	р. 6-7
A Trapper Creek Route	13.4 km return	Ski to Hidden Cove Campground (5.9 km one way) or head south and return along the lake.	р. 6,16

Tips for planning a light backcountry trip

- Visit the Jasper Information Centre.
- Familiarize yourself with trail information before starting.
- Choose a trail suitable for your group.
- Check weather forecast and trail conditions.
- Do not travel alone.
- Tell somebody where you are going, when you'll be back and who to call if you don't return.
- Be prepared for sudden weather changes.
- 14 Trails are not patrolled—use them at your own risk.

Information

For alpine touring and mountain safety visit: **parksmountainsafety.ca**

Daily avalanche bulletin: **pc.gc.ca/avalanche** Parks Canada Visitor Safety: **780-852-6155**

EMERGENCY: Call 911

Dark Sky Preserve

On March 26, 2011 the *Royal Astronomical Society* of *Canada* (RASC) officially designated Jasper National Park as a Dark Sky Preserve. That means the park makes a special commitment to protect and preserve the night sky and reduce light pollution.

Marmot Meadows Winter Hub

Join us at Marmot Meadows Winter Hub just south of Whistlers Campground on Highway 93 for activities, adventure and interactive learning. You can ski on your own then join an interpreter around the fire for stories. Also, try your hand at new skills—like making a fire with flint and steel or cooking bannock on a stick.

A traditional tipi welcomes you to the meadows and provides the setting for Indigenous programs and cultural teachings. Enjoy a variety of programs, including wildlife tracking where you will do a bit of hiking or snowshoeing while trying out some of the park's telemetry equipment. In the evening, try a guided dark sky snowshoe hike.

Programs and activities will be offered every weekend between January 2 – March 26, 2017, generally from 11:00 a.m. – 3:00 p.m. and in the evening at 7:00 p.m.

Christmas Holidays

Dec. 27, 2016 - Jan. 2, 2017 from 11:00 a.m. – 3:00 p.m: we will be on site every day with fireside stories and activities.

7:00 p.m: join us nightly for a Dark Sky Program and warm drinks around a crackling campfire.

Visit us at Marmot Meadows for a New Year's Eve Dark Sky Event on December 31.

Interpretation and Events

Jasper Dark Skies

In fall and winter park interpreters offer dark sky programs that highlight the importance of maintaining our dark sky status from both light reduction perspective and for the benefit of Jasper's nocturnal critters.

Did you know? Encompassing over 11,000 km², Jasper National Park is the second largest dark sky preserve in the world!

Events Jasper in January

Adventure Week (Jan. 12 – 15): Featuring crosscountry skiing, snowshoeing, fat biking and adventure inspired activities and programs at Marmot Meadows.

Appetites Week (Jan. 19 – 22): Try your hand at cooking over the campfire at Marmot Meadows. Bannock, s'mores and lots more—yum!

Arts Week (Jan. 27 – 29): Join us for a series of arts and crafts workshops at Marmot Meadows in the tipi and winter shelter.

February and March

Check out the programs offered every weekend that help you learn to love winter, and our extended programming for Family Day weekend.

NOTE: Check online at **pc.gc.ca/jasper-interpretation** for a detailed program schedule.

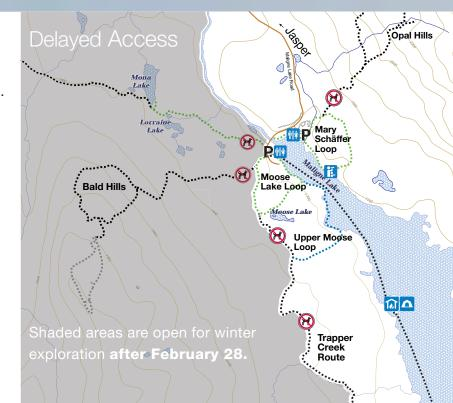


Maligne Canyon

Visit frozen waterfalls and surreal ice formations at Maligne Canyon ((AF), page 11), just a short ten-minute drive from town. Guided ice walks are available from local tour companies (see page 6) or, if you feel like taking it up a notch, try ice climbing with a certified mountain guide.

Medicine Lake and Maligne Lake

Grab your snowshoes and head up to either Medicine Lake ((E), page 10) or Maligne Lake ((G), (H) and (I), page 10)to explore the peaceful wintery landscape. Enjoy some great beginner snowshoe trails or, if the lake is safely frozen, explore the shoreline and take in the surrounding wide open views.



Woodland Caribou and Maligne Lake

Woodland caribou inhabit some of the most scenic alpine landscapes of the mountains in Western Canada, including Jasper's Maligne Lake region.

The caribou that call Jasper National Park home migrate between the alpine (above treeline) and subalpine (just below treeline) forests in response to seasonal changes. This is because they like it cold and snowy. A true winter specialist, woodland caribou's large "snowshoe" hooves, warm fur and ability to survive on a diet of lichen help them avoid predators by staying high in the mountains through winter. However, one of the threats to caribou are packed trails that lead into their habitat as they allow predators to access areas they would not have travelled to otherwise.

Jasper National Park is home to four distinct herds of woodland caribou whose habitats are found in the northern ranges of the park, in the Tonquin Range, and in the Maligne-Brazeau ranges. This last herd uses the high elevation areas near Maligne Lake as part of their habitat.

Woodland caribou populations have been steadily declining and they are considered a Species at Risk. As a leader in conservation, Parks Canada is taking action to protect them, at Maligne Lake and elsewhere in the park. You can help too!

At Maligne Lake:

- Bald Hills (this is avalanche terrain be prepared).

Tonguin Valley, Brazeau and North Jasper:

February 28 for the Brazeau and North Jasper.

Icefields Parkwav:

To learn more visit: pc.gc.ca/caribou



1. From November 1 to February 28, enjoy the open, lower elevation trails open year-round, such as the Mary Schäffer Loop, Moose Lake loops and Trapper Creek Route. 2. After February 28, when the snowpack hardens naturally and trails packed by humans become less of an advantage to predators such as wolves, you are welcome to head up to

1. Access is delayed from November 1 until February 16 for the Tonquin Valley, and until

1. From south of Sunwapta Falls through to Beauty Creek Hostel, a reduced speed zone is in effect from February 1 – May 1. Caribou are seen here every year. Drive with care.

Winter Camping

Campgrounds opening early for Spring 2017!

Come back this spring to beat the summer rush.

Campground	Opening	Fees	# of sites
Whistlers	May 3	\$27.40-\$38.20	781
Wapiti Summer	May 3	\$27.40-\$32.30	364
Wabasso	May 17	\$21.50-\$27.40	231

Visit **reservation.pc.gc.ca** anytime on or after **January 10, 2017** to book your campsite.

CAMPGROUNDS AND SERVICES	Electrical	Sani Dump	Flush Toilets	Pit Toilets	Showers	Firepit	Cooking Shelter	Drinking Water	Disabled Access	OPEN DATES	FEES	NUMBER OF SITES
JASPER												
A Wapiti Winter	e∎		ŀ			<u>ال</u> ه-	Ē	ť	Ŷ.	Oct. 10 - May 24	\$32.30* \$27.40	40 with elec.* 40 tent
A Whirlpool						X	₽			Dec. 15 - April 1	\$15.70	10 tent-6 RV
BANFF												
Tunnel Mt. Village II	e:₽	6	₽				Æ	ť	Ŀ.	Open year round	\$32.30	188
Lake Louise Trailer	₽₽	8,	7			-\$X		£1	Ŷ	Open year round	\$32.30	189
						. c	- 1 :- 4					a and an all the late

Camping season dates are approximate; please confirm at information centres prior to heading out. Sites are available on a first-come, first-served basis, so arrive early. All winter campgrounds are self-registration. Daily fire permits cost \$8.80 extra. Camping permitted in designated campgrounds only.

Frontcountry Camping with a Backcountry Vibe

Whirlpool Winter Hub and Camping In addition to over 25 km of groomed cross-country ski trails that begin from here, this hub (page 13) offers a winter shelter and winter camping. Camping is available on a first come, first serve self-registration basis. There are sites for tents as well as RVs. Note: there is no power or water on site.

Backcountry Camping Hidden Cove

8 km return • Trailhead: End of Maligne Lake Road, 48 km from Jasper Townsite Located 4 km down Maligne Lake, Hidden Cove can be reached by fat bike, snowshoes and skis. A great family campground with four tent pads, a fire pit, picnic tables, a grey water pit, a cook shelter and food storage lockers. Safe ice travel between mid-January and early April.

Big Bend

14 km return • Trailhead: Sunwapta Falls, 54.4 km south of Jasper on Highway 93 Rolling along the upper Athabasca Valley, this trail follows a wide fire road. The campground is accessible by skis, snowshoes or fat bike. This trail takes you to a campsite with incredible views of Dragon Peak and the Athabasca River. There are four tent pads, picnic tables, a fire pit and food storage cables.

Wilcox Winter

Wilcox Parking Lot, 106 km south on Highway 93 Located on the Icefields parkway, Wilcox is a simple bivouac campsite for mountaineers next to the highway.

How to book your backcountry experience

A backcountry permit is required to camp in Jasper's backcountry. For more information or to obtain a permit, call 1-877-737-3783 or visit reservation.pc.gc.ca

THE ICEFIELDS PARKWAY Winter Driving Guide

KM FROM LAKE LOUISE

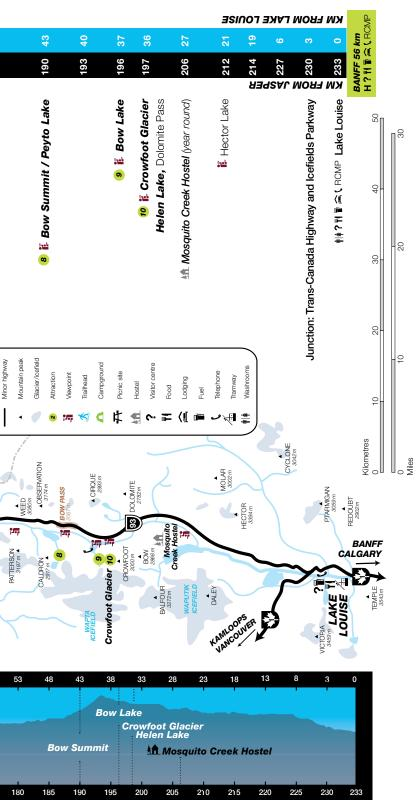
	ROM LAKE																																				
233	231	229	227	224	219	208	203	201	199	196	192	183	2	161 156		149	148	146	139	137	130	129	127	125	122	121	117	120	109	102	96	6	8	80	79	74	60
0	2	4	9	6	14	25	30	32	34	37	41	50	54	72 77	: 3	84	85	87	94	96	103	104	106	108	111	112	116	117	124	131	137	142	152	153	154	159	173
KM F	ROM JASP	ER																																			
솔 H 후 웹 룸 ¢ ROMP JASPER TOWNSITE	<u>依</u> 考 Marmot Meadows 軌 Jasper International Hostel	🐔 🛆 👼 📞 Wapiti Winter	 Image: A state of the state of	 2 \$ (Vallov of the Eigel above 	Adrey of the Free Lake	F Athabasca Pass	爻	祉 🕻 Athabasca Falls Hostel		悄阑陌 Goats and Glaciers			4		- - - - - - - - - - - - - - - - - 	♣ Mushroom and Diadem Peaks	¶≇ 嶅 \ Beauty Creek Hostel	🎄 Beauty Creek	배章 译 Stutfield Glacier	해해 😰 Tangle Falls. Watch for sheep!	6 🖡 🐔 Athabasca Glacier Viewpoint		●● 会(Wilcox Pass	SUNWAPTA PASS (Banff and Jasper boundary)	航 Hilda Creek Hostel	∳l ∔ 7 Parker Ridge	Nigel Pass	🔓 Bridal Veil Falls	배峰 й Weeping Wall		Sunset Pass and Sunset Lookout	航 Rampart Creek Hostel (year round)	Glacier Lake	Junction: David Thompson Highway (#11)	帷 能 开 Saskatchewan Crossing Viewpoint	Mistaya Canyon	Chephren Lake
PHINOLOUNE BUILD	Marmot Meeddows	AOULA AOULA TEKARRA 2000 AOULA AOULA ZOSSIII	Whithout A A A A A A A A A A A A A A A A A A A		IIIA 念点 式 订 3	KEPACEJIN Zasin ASOPER		CHARTIE CHARTIE Sameson Sameson Sameson Sameson			S CHAIN P	BRAZEAU		econo	NELSON FISON	actor A action A mustamon accent	ALBERTA WOOLEVIIIA ALO ANDRA WOOLEVIIIA ALO BARANA SAGA SUNVAPTA	Sezz m mouri	THE TWINS	atronenenenenenenen in anderenenen asossenenenenenenenenen in anderenenenenenen anderenenenen anderen anderen a	SNOWDOWE Attrabasca Glacier Viewpoint	T				Set m Sat m	DOLENAN AISSER	ARTHAN ARAMA ARAMAN ARA	The most of the second se	FEA SMIS	3266m WILCON 3261 m Sastationen Sastationen		FORES SAREACH SAREACH	MURCHISON	CHEPHIPEN CHEPHIPEN 2206m - TOTEM 3755m		ARIES A 2386/m 3084/m Mor highway
2100 m 2000 m 1800 m 1600 m 1400 m 1200 m	233 228 ICEFIEL ELEVAT Junctio	223 DS PA ION PF n with Valley eadows	218 213 RKWAY ROFILE		203 abasca	•		188 ' a Falls H		178 wapta	173 Falls	168	163	3 158	1		148 Beau	143 Ity Cr			W asca (Vilcox Park Park Glacier A Wilcox	ass ker Ric Viewp	dge ooint		108 ping l		ľ			Sas	ver Cr	78 newan ossing		68	63	58

65 70 75 80 85 90 95 100 105 110 115 120 125 130 135 140 145 150 155 160 165 170 175

KM FROM JASPER

15 20

1000 m



Winter Wildlife

Winter is the perfect time of year to look for wildlife tracks. Learn how to identify a few tracks and find out whose habitat you're sharing. It is a challenge for wildlife to survive in the winter, but you can help make it easier by giving them lots of space.

Characteristics

Built like a large German Shepherd, with longer legs. Colour can vary from white to black.

Where to find Throughout the park but particularly in valley bottoms.

Characteristics

White rump, males: thick curved horns, females: narrow horns, short light brown fur.

Where to find Near steep rocky terrain.





Elk



Covote



Characteristics Narrow black horns, beard,

Characteristics Brown body, darker neck and large tan rump patch. Backwards

slanting antlers.

Where to find

town.

colour.

Valley bottoms and

found in and around

Characteristics

Medium-sized dog.

Thick, bushy tail.

Grevish-brown in

Where to find

Valley bottoms.

long white hair.

open areas. Commonly

Where to find Near steep rocky terrain.



Drive safely along the Icefields Parkway

- Plan to start early and complete your drive (with time for exploration and stops along the way) during daylight hours. Snow clearing and maintenance begins at 7 am and ends at 3:30 pm. Plus, you'll want lots of daylight to take in all the epic views!
- Ensure your car has snow tires—look for the snowflake symbol. Snow tires are mandatory from November 1 to April 1 on the Parkway.
- M+S
- Fill your gas tank and bring extra windshield washer fluid. There are no services along the Icefields Parkway in winter.
- Have a safety kit in your vehicle that includes: a cell phone (service available on each end of the Parkway but not en route), water, energy bars, candles, extra clothing and blankets.
- Tell someone your route, when you are leaving and when you plan on arriving.
- There is no cell phone reception from Athabasca Falls to Lake Louise. For emergencies there are pay phones along the Parkway.
- Ensure you are comfortable with winter driving conditions. Drivers should travel based on comfort level and experience.

More Information

JASPER INFORMATION CENTRE: 780-852-6176 LAKE LOUISE VISITOR CENTRE: 403-522-3833 **BANFF VISITOR CENTRE: 403-762-1550** pc.gc.ca/jasper • pc.gc.ca/banff

Trail Reports

pc.gc.ca/jaspertrails pc.gc.ca/banfftrails

Safe Viewing Tips

Winter wildlife viewing provides exciting and educational opportunities for the whole family. Here are a few tips to make sure your viewing experience is safe for your family and the wildlife.

If you stop while driving...

- Pull over where it is safe to do so.
- Use your hazard lights to alert other drivers.
- Observe and photograph wildlife from the safety of your car.
- Remain a respectful distance from wildlife.

Bighorn Sheep

NEVER feed wildlife.

If you encounter a cougar, a covote or a wolf...

- Immediately pick up small children and pets.
- Do not turn your back. Back away slowly while maintaining eye contact.
- Do not run; it may trigger an attack.
- Do not play dead.
- Make yourself appear as large as possible; wave an object above your head.

Winter Driving Safety



To experience the beauty of winter in Jasper, winter-worthy vehicles, warm clothing, patience and a little preparation will help ensure a safe and exhilarating journey.

The Parkway is not salted so it can often be covered in compact snow. During long periods of stable weather, even sanded compact snow can result in challenging driving conditions.

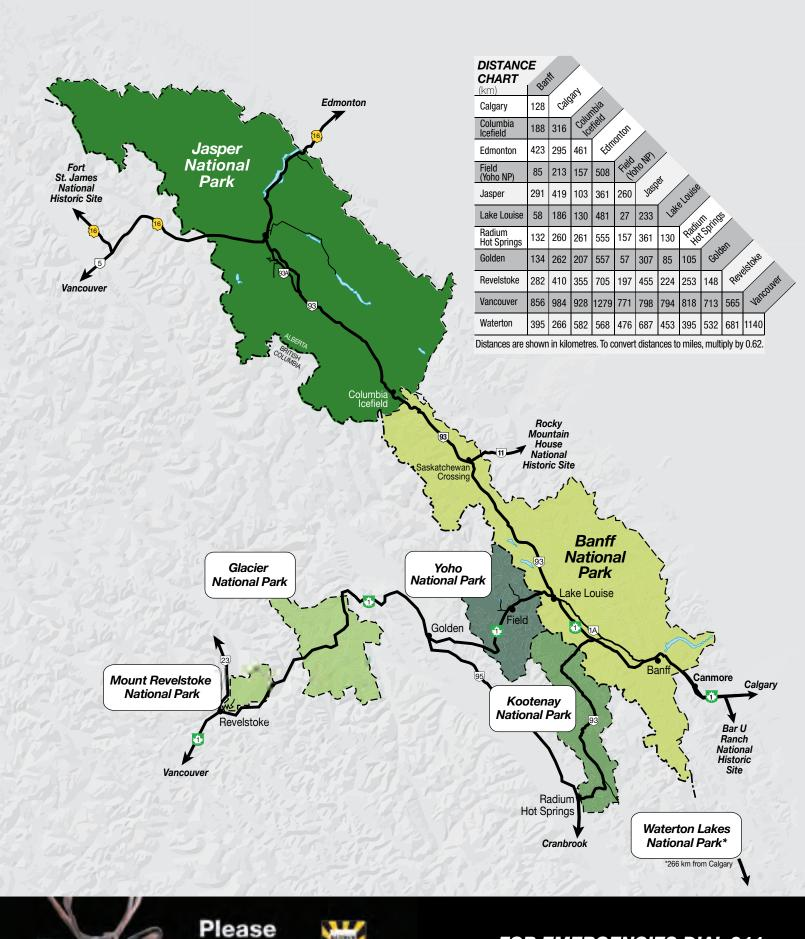


- Road reports are based on the worst condition . that a driver may encounter over the road's entire 230-kilometre length. As in any mountain environment, weather can change very quickly, often changing the road conditions.
- Don't forget your winter-worthy play gear (warm ٠ waterproof clothing, boots, snowshoes, skis, etc.). You will want to stop and explore the magic of winter along the way!



Check the road conditions and the weather forecast before you leave town:

Road Conditions : 511 • alberta511.ca • drivebc.ca Weather Forecast : Jasper 780-852-3185 • Banff 403-762-2088 weather.gc.ca • Visit an information centre



MARINUM

90

slow down,

for your safety

and ours.

FOR EMERGENCIES DIAL 911 (Police, fire and ambulance)

Cell phone coverage is not reliable in all areas of the mountain parks.